

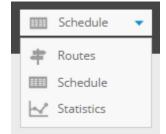
1.- Viewing results

You can view the results as a grid, report, statistics, map and routes. We recommend you to use the following three:

A) Route:

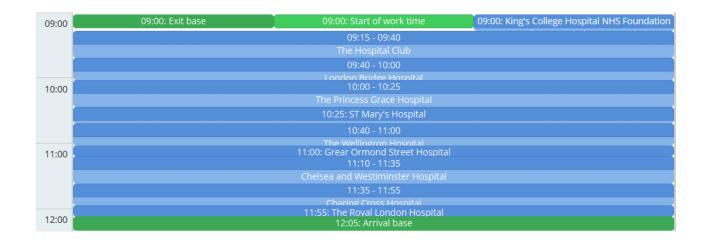
This option allows you to geographically locate the itineraries to perform directly on the map. Straight lines are the outline of the route; when you check the path to the GPS or mobile app the route might also be displayed street by street.





B) Grid:

This option provides an overview of the planning of all daily routes organized by vehicle



C) Statistics:

This option allows a quantitative view with indicators of the planning results in a table

Total time:	03:05:00	Worked hours costs:	61.67	Planned clients:	10
Total kilometers:	-0.01 Km	Total mileage cost:	-0.01	Discarded clients:	0
Amount cost:	61.66	% expected punctuality:	100,0 %	Number of vehicles used:	1
				Discarded vehicles:	1

2.- Saving results

A)

Excel

You can save all results to Excel and to your GPS:

Download the planned route in Excel.



		A	В	С	E	F
1		Vehicle	Name	Time	Client	Client name
2	1	2015-06-02	José Pérez	09:00:00		Departure
3	1	2015-06-02	José Pérez		9	Hotel9
4	1	2015-06-02	José Pérez		11	Hotel11
5	1	2015-06-02	José Pérez		6	Hotel6
6	1	2015-06-02	José Pérez		14	Hotel14
7	1	2015-06-02	José Pérez	10:58:27	3	Hotel3
8	1	2015-06-02	José Pérez	11:30:11	1	Hotel1
9	1	2015-06-02	José Pérez	12:07:33	4	Hotel4
10	1	2015-06-02	José Pérez	12:29:44		Arrival
11	2	2015-06-02	David López	09:00:00	_	Departure
12	2	2015-06-02	David López		8	Hotel8
13	2	2015-06-02	David López		15	Hotel15
14	2	2015-06-02	David López		13	Hotel13
15	2	2015-06-02	David López		12	Hotel12
16	2	2015-06-02	David López	10:36:40	7	Hotel7
17	2	2015-06-02	David López		2	Hotel2
18	2	2015-06-02	David López		10	Hotel10
19	2	2015-06-02	David López	11:37:32	5	Hotel5
20	211	2015-06-02	David López	12:05:51		Arrival




Excel

B) GPS

Download the proper file for your GPS. Click on the file type according to the model of your GPS:

> For a Garmin GPS: click ".gpx" For a Tom Tom GPS: click ".itn" From your PC, you must copy the file to your GPS.



Besides, you'll be able to transfer the route to the TRACKING IN REAL TIME MODULE, if you decided to hire it.